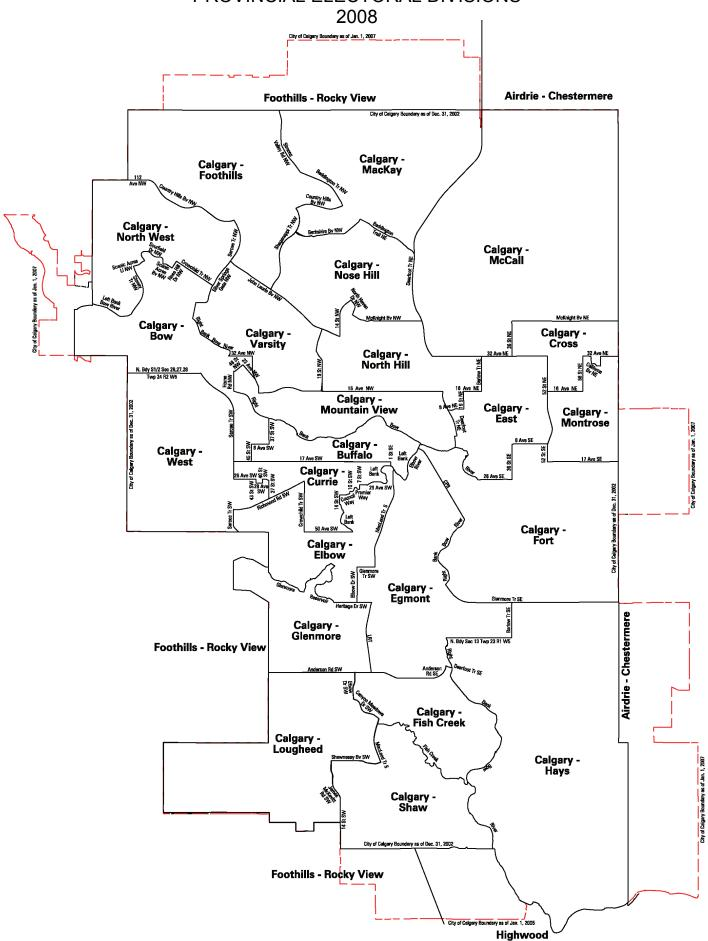
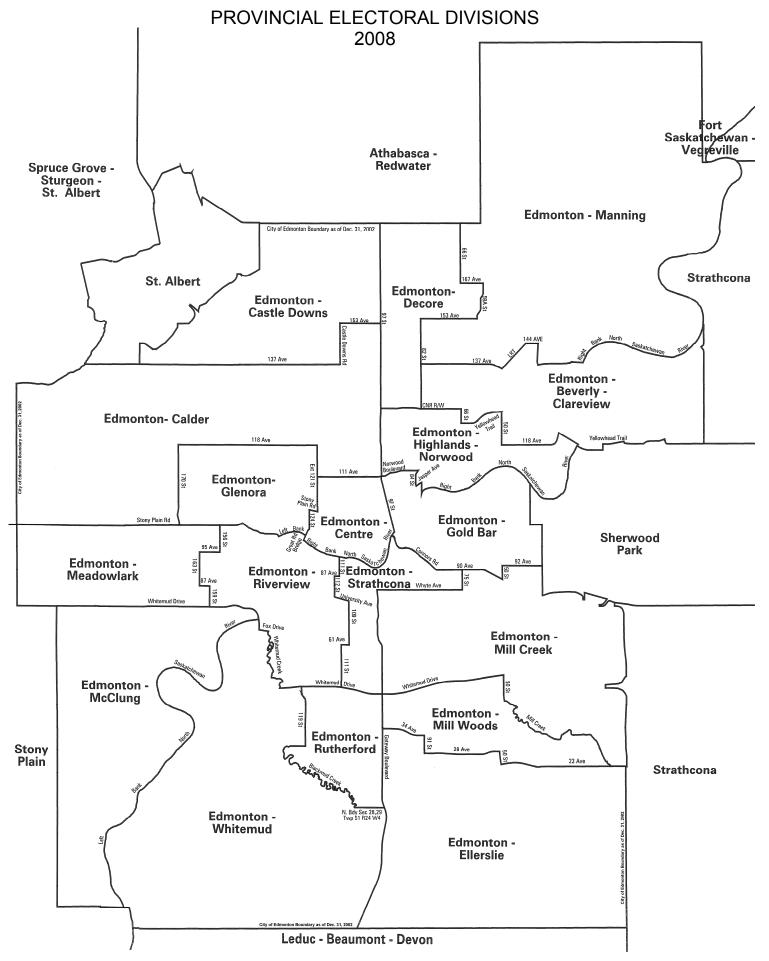
MAPS

- Calgary
- Edmonton
- Grande Prairie and Area
- Lethbridge and Area
- Medicine Hat and Area
- Red Deer and Area
- St. Albert and Area
- Sherwood Park and Area
- Alberta

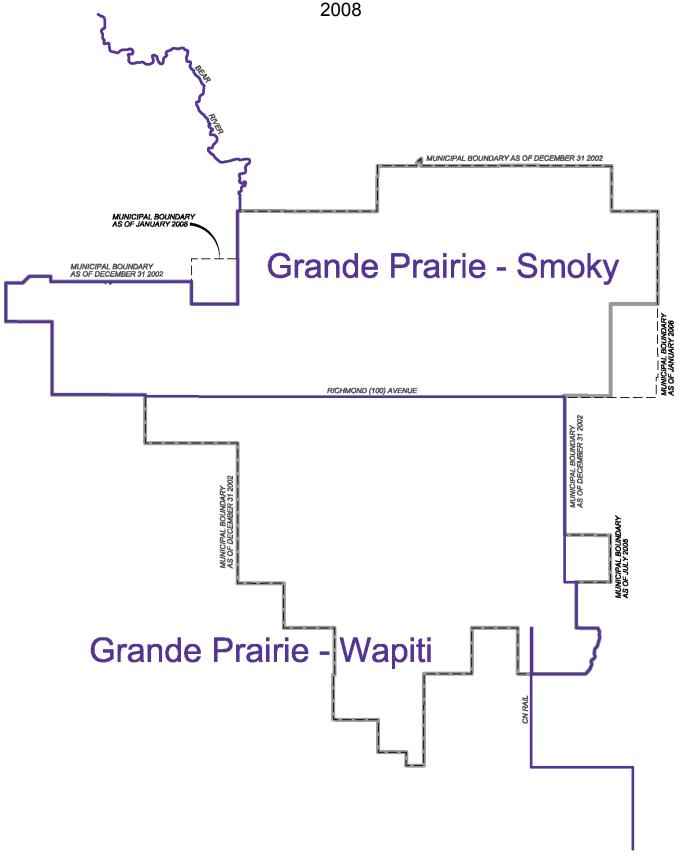
CALGARY



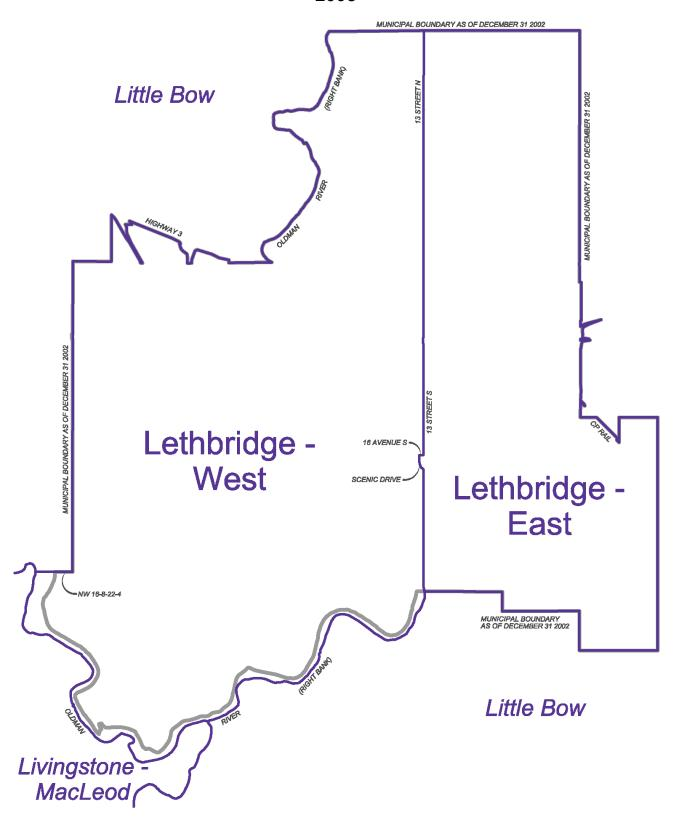
EDMONTON



GRANDE PRAIRIE AND AREA



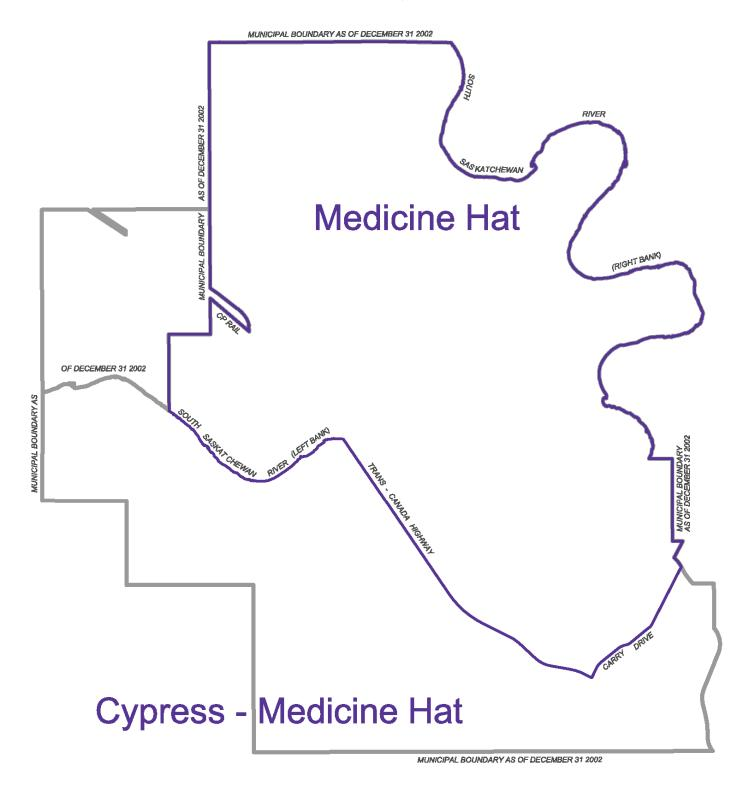
LETHBRIDGE AND AREA



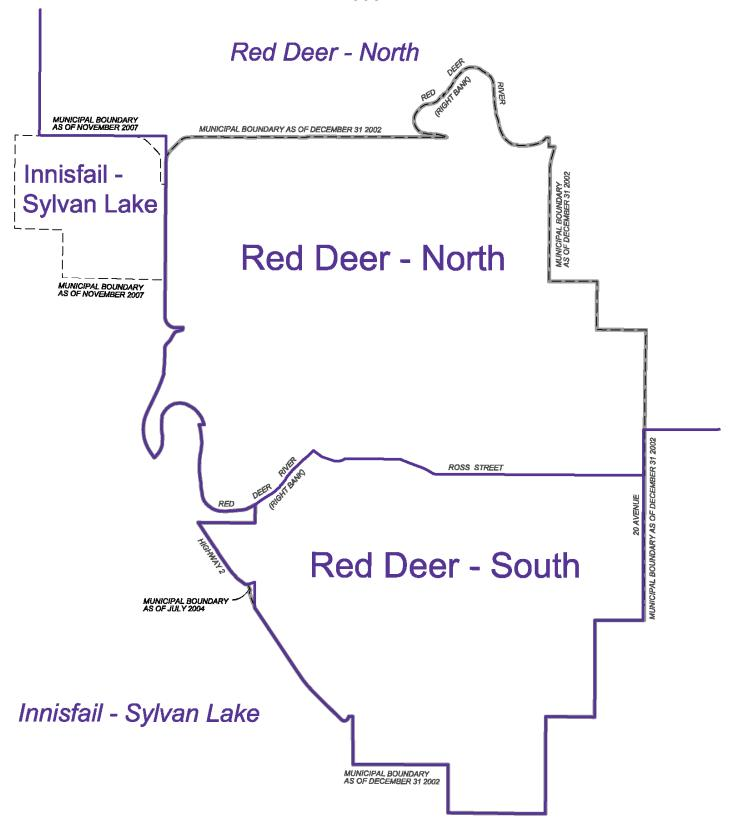
MEDICINE HAT AND AREA

PROVINCIAL ELECTORAL DIVISIONS 2008

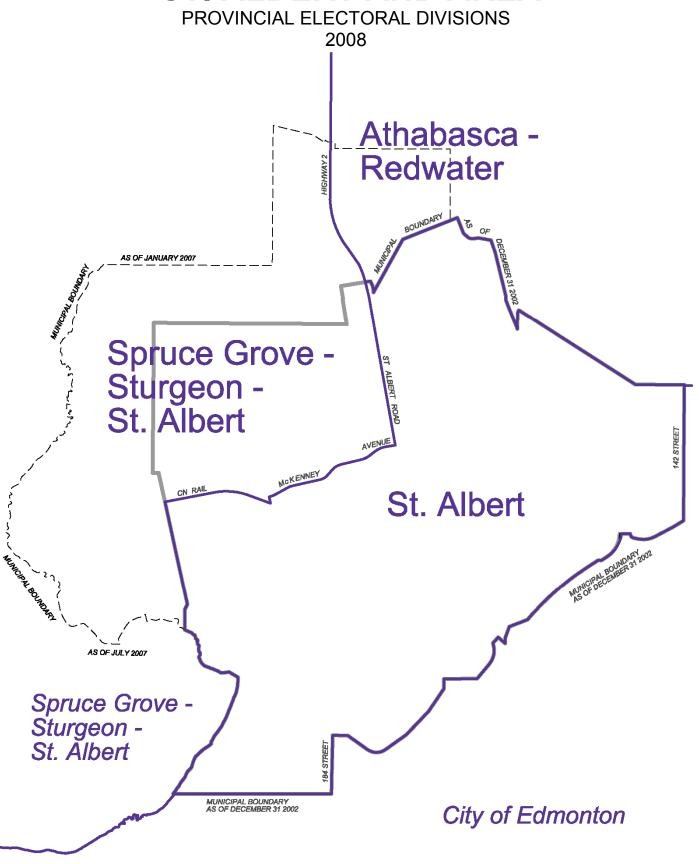
Cypress - Medicine Hat



RED DEER AND AREA



ST. ALBERT AND AREA



SHERWOOD PARK AND AREA

PROVINCIAL ELECTORAL DIVISIONS 2008 Strathcona City of Edmonton Strathcona MUNICIPAL BOUNDARY AS OF DECEMBER 31 2002 HIGHWAY 16 MUNICIPAL BOUNDARY AS OF DECEMBER 31 2002 (RIGHT BANK) **Sherwood Park** SHERWOOD PARK WYE ROAD MUNICIPAL BOUNDARY AS OF DECEMBER 31 2002 City of Edmonton Strathcona